#### ATTACHMENT E - PRICE PROPOSAL FORM - FUNCTIONAL AREA I- A

The Contractors shall determine which Functional Areas to propose (one, two, or all three). The AOC reserves the right to make one or multiple awards.

#### Functional Area I-A: Conservation of Atlas

[	DESCRIPTION	* \$ PRICE
(l)	Burr & Dewitt. An Atlas of the State of New York, 1829, elephant folio containing 54 hand-colored maps.	
	<u>FA IA- TOTAL</u>	

## Functional Area I-B - Conservation of Atlas

	DESCRIPTION		
)	Burr & Dewitt. An Atlas of the State of New York, 1829, elephant folio containing 54 hand-colored maps.		
	<u>FA IB-TOTAL</u>		

## Functional Area II: Conservation and Framing of Six Large Maps

	DESCRIPTION	* \$ PRICE
2	De Vaugondy: (Map) Carte de la Virginie et du Maryland (Fry/Jefferson), 1755.	
3	Homann: (Map) Virginia, Maryland, and Carolina in America Septentorionali, 1740.	
Ч	Lucas: (Map) The Plan of the City of Baltimore, 1823.	
5	Martenet: (Map) Central and Southern Maryland, 1886.	
9	Martenet: (Map) Prince George's County, Maryland, 1861.	
1	Senex: (Map) A New Map of Virginia, Maryland, and the Improved Parts of Pennsylvania and New Jersey, 1719.	
	<u>FA II - TOTALS</u>	

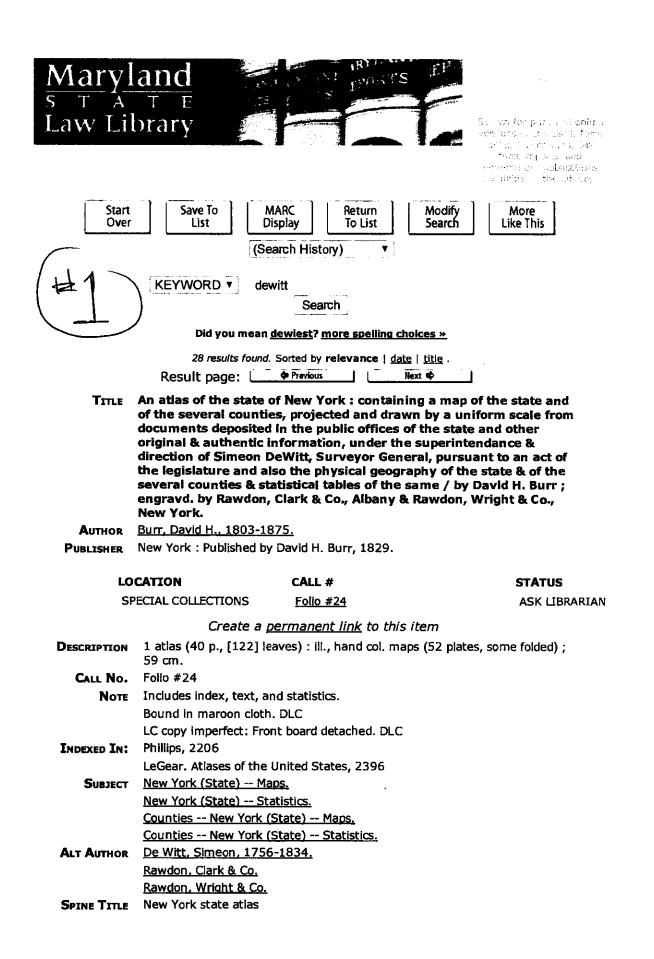
DESCRIPTION	* \$ PRICE
Arrowsmith & Lewis: (Map) Maryland, 1805. 2016 appraisal value: \$300.(11" x 9")	
Bell: (Map) Map of Maryland with Part of Virginia and Pennsylvania, 1781. 2016 appraisal value: \$850. (8" x 9.5")	
Billen: (Map) Carte de la Virginie Mari-land et Tiree des Meilleures Cartes Angolisse, 1764. 2016 appraisal value: \$850. (9" x 12")	·····
Bowen: (Map) New and Accurate Map of Virginia and Maryland, London, 1747. 2016 appraisal value: \$2,000. (16" x 9.75")	
Buchon: (Map) Carte Geographique Statistique et Historique du Maryland, 1821. 2016 appraisal value: \$800. (11" x 18.5")	
Carey: (Map) Maryland, 1805. 2016 appraisal value: \$600. (9.75" x 8")	
Carey: (Map) Maryland, 1822. 2016 appraisal value: \$850. (22" x 17")	
Frank Gray: (Map) Map of Maryland, Delaware, and the District of Columbia with Insets of Dover, Wilmington, and Annapolis, Philadelphia, 1875. 2016 appraisal value: \$300. (16.5" x 27")	
Moll: (Map) Map of Maryland and Virginia, London, 1717. 2016 appraisal value: \$1,000. (12.75" x 8.75")	
Harper's Weekly: (Map) Pictorial Map of the Seat of War, June 1861. 2016 appraisal value: \$250. (14" x 20")	
Homann: (Map) Virginia and Maryland, c1720. 2016 appraisal value: \$2,000. (8.5" (x 8")	
Kitchin: (Map) Delaware Map of Maryland, London, 1757. 2016 appraisal value: \$600. (6.5" x 8.75")	
Lodge: (Map) A New and Accurate Map of Virginia and Part of Maryland and Pennsylvania, 1780. 2016 appraisal value: \$1,500. (15.5" x 12.5")	
Lucas: (Map) Baltimore, 1824. 2016 appraisal value: \$5,000. (15" x 21.5")	
Mason and Dixon: (Map) Maryland, 1769. 2016 appraisal value: \$2,000. (8.5" x 24.5")	
Payne: (Map) States of Maryland and Delaware, 1799. 2016 appraisal value: \$400. (9" x 10.5")	
Prevost: (Map) Carte de la Baye de Chesapeack, 1757. 2016 appraisal value: \$800. (14" x 11.5")	
Salmon: (Map) Map of Virginia and Maryland, c1750. 2016 appraisal value: \$300. (11" x 8.5")	
Salmon: (Map) Virginia and Maryland, 1786. 2016 appraisal value: \$400. (6" x 8")	
Senex: (Map) Virginia and Maryland, nd. 2016 appraisal value: \$500. (11" x 8")	
Unknown: (Map) A New Map of the Province of Maryland in North America, 1780. 2016 appraisal value: \$650. (13" x 12	
<u>FA III TOTALS</u>	

# Functional Area III: Conservation and Matting of Twenty-One Maps

.

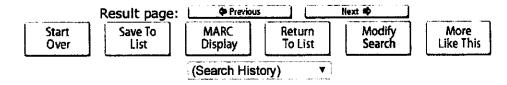
.

RFP No. K17-0037-28 MARYLAND STATE LAW LIBRARY CONSERVATION PROJECT



OCLC No. 124072501

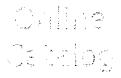
.



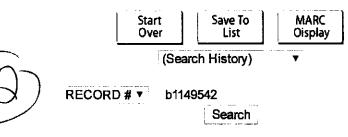
#### Maryland State Law Library Robert C. Murphy Courts of Appeal Building 361 Rowe Blvd. Annapolis, MD 21401 Phone: 410.260.1430 | Toll Free in Md 1.888.216.8156 | Fax 410.260.1572 Open to the public Mon, Wed, Fri 8:00 am to 4:30 pm | Tue and Thu 8:00 am to 9:00 pm | Sat 9:00 am to 4:00 pm lawlibrary@mdcourts.gov

People's Law Library of Maryland | Maryland Judiciary | Courts of Appeals and Special Appeals | Circuit Courts | District Court





Search for only and ordine ensis na come com cooks, Baus by cash tesh TORCE DEPORTS, 200 gevernmen obbiltations available at the ubrary.



TITLE Carte de la Virginie et du Maryland / dressée sur la grande carte angloise de Mrs. Josué Fry et Pierre Jefferson ; par le Sr. Robert de Vaugondy, géographe ordinaire du Roi.

Robert de Vaugondy, Gilles, 1688-1766. AUTHOR

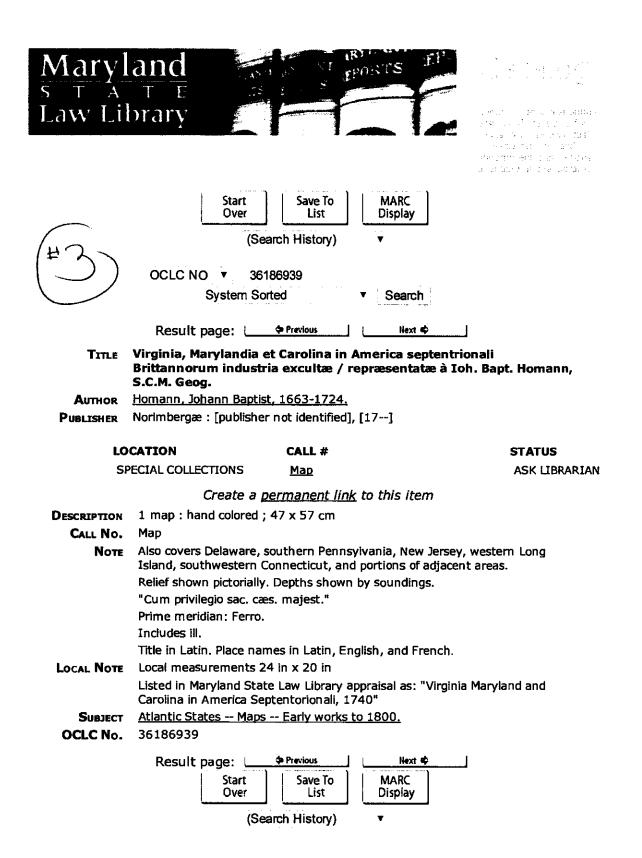
.

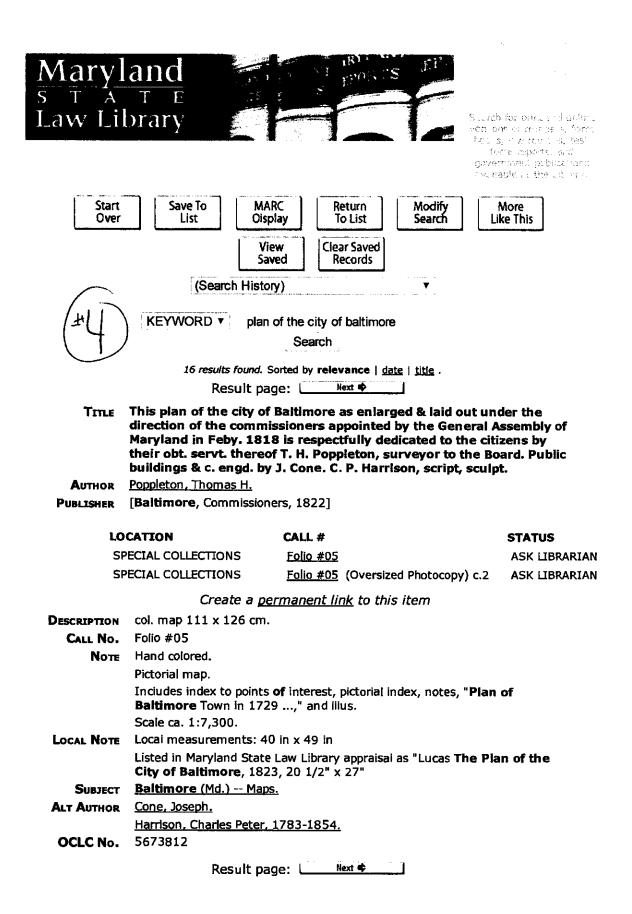
.

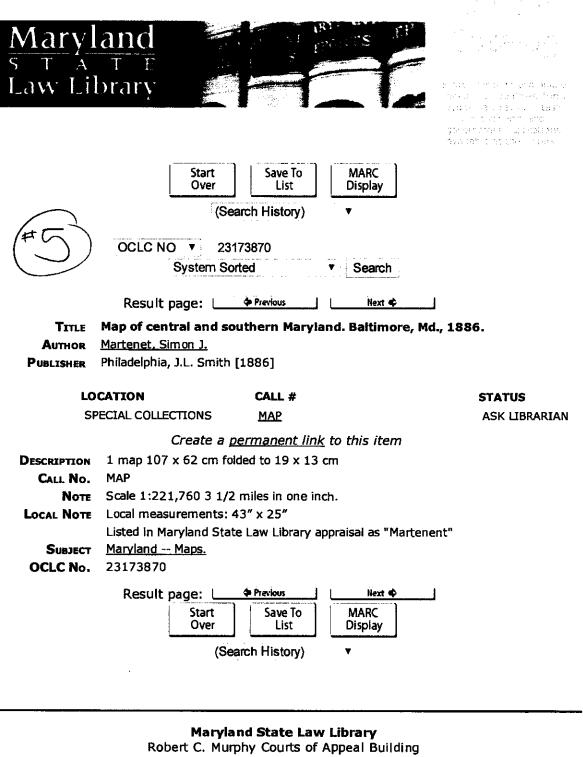
PUBLISHER	[Paris?] : [publisher not identified], 1755.					
	RELATED ONLINE MATERIAL					
LO	CATION CALL #	STATUS				
SF	PECIAL COLLECTIONS Map	ASK LIBRARIAN				
	Create a <u>permanent link</u> to this item					
DESCRIPTION	1 map : hand colored ; 49 x 63 cm					
CALL NO.	Мар					
Νοτε	Relief shown pictorially.					
	Hand colored.					
	"Gravé E. Haussard."					
	Shows Virginia, Maryland, and "De La War counties."					
LOCAL NOTE	Local measurements: 26" x 20"					
SUBJECT	r <u>Virginia Maps Early works to 1800.</u>					
	<u> Maryland Maps Early works to 1800.</u>					
	Middle Atlantic States Maps Early works to 1800.					
	<u>Virginia Maps 1755.</u>					
	<u> Maryiand Maps 1755.</u>					
	<u>Middle Atlantic States Maps 1755.</u>					
ALT AUTHOR	тнок <u>Robert de Vaugondy, Gilles, 1688-1766.</u>					
	Fry, Joshua, approximately 1700-1754.					
	Jefferson, Peter, 1708-1757.					
	Haussard, Elisabeth.					
OCLC No.	OCLC No. 83330478					
	Start Save To MARC Over List Display					

(Search History)

▼







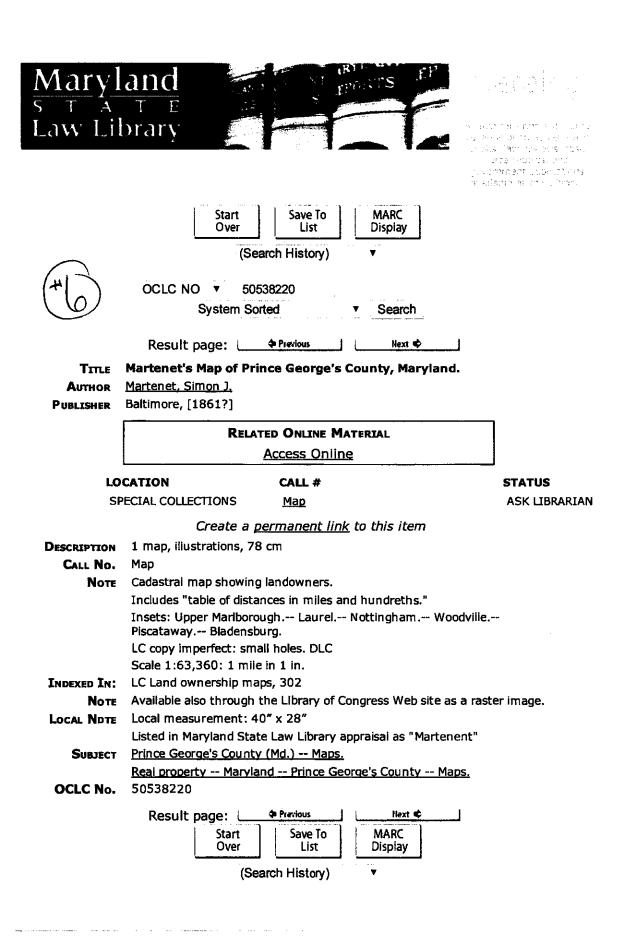
361 Rowe Blvd. Annapolis, MD 21401

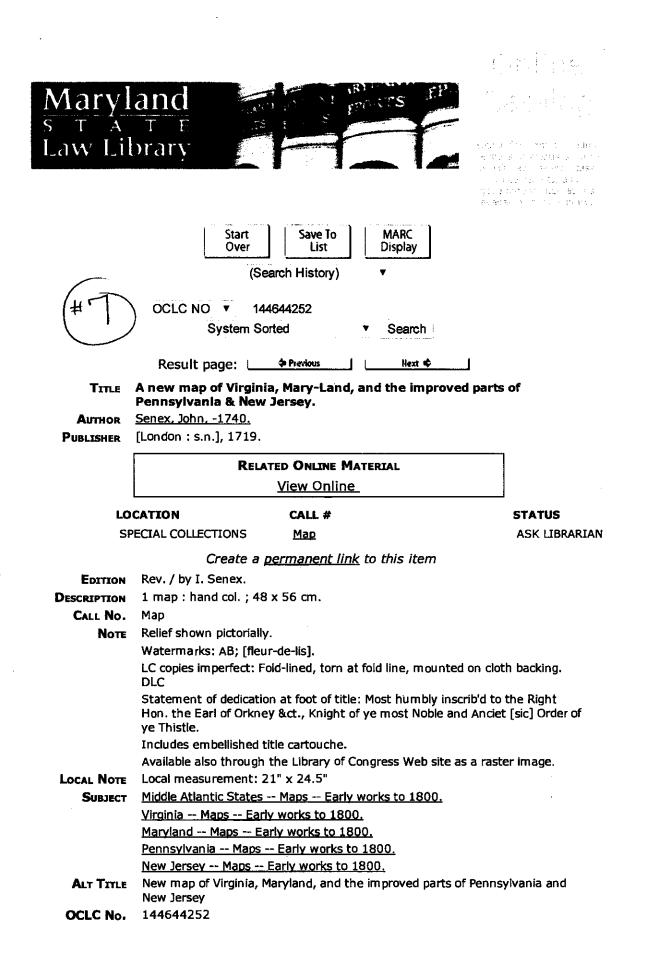
Phone: 410.260.1430 | Toll Free in Md 1.888.216.8156 | Fax 410.260.1572

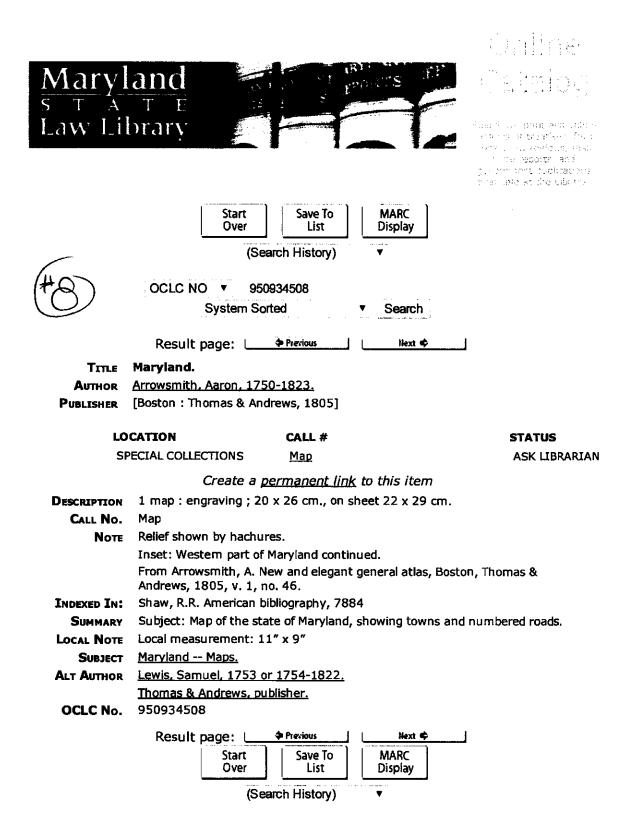
Open to the public Mon, Wed, Fri 8:00 am to 4:30 pm | Tue and Thu 8:00 am to 9:00 pm | Sat 9:00 am to 4:00

pm

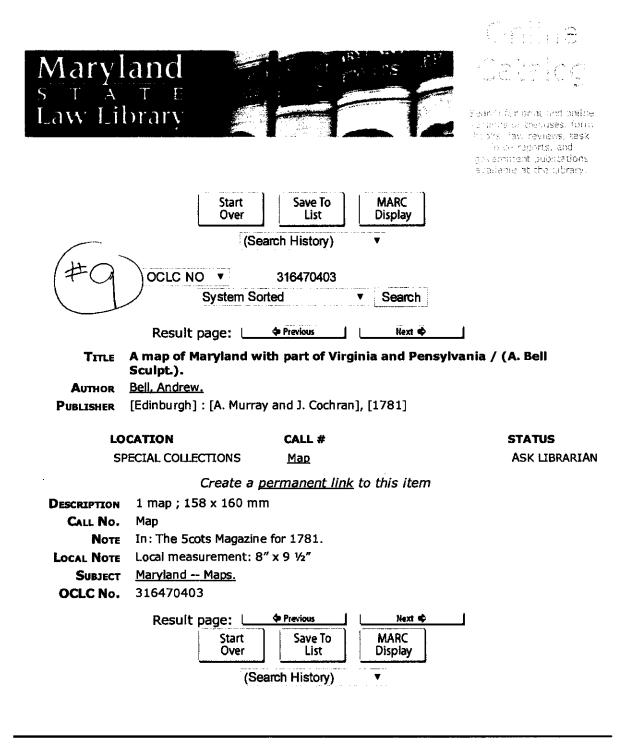
lawlibrary@mdcourts.gov



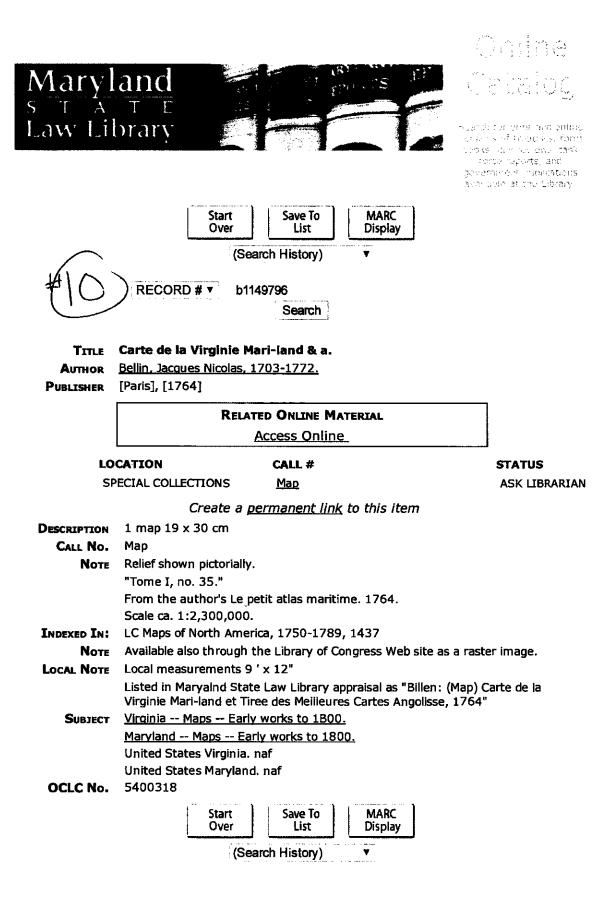


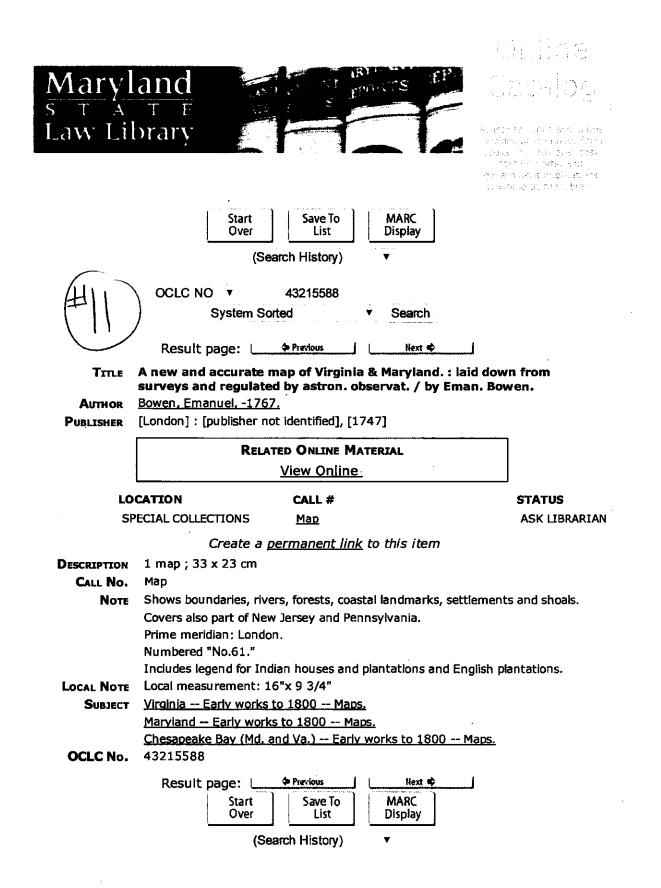


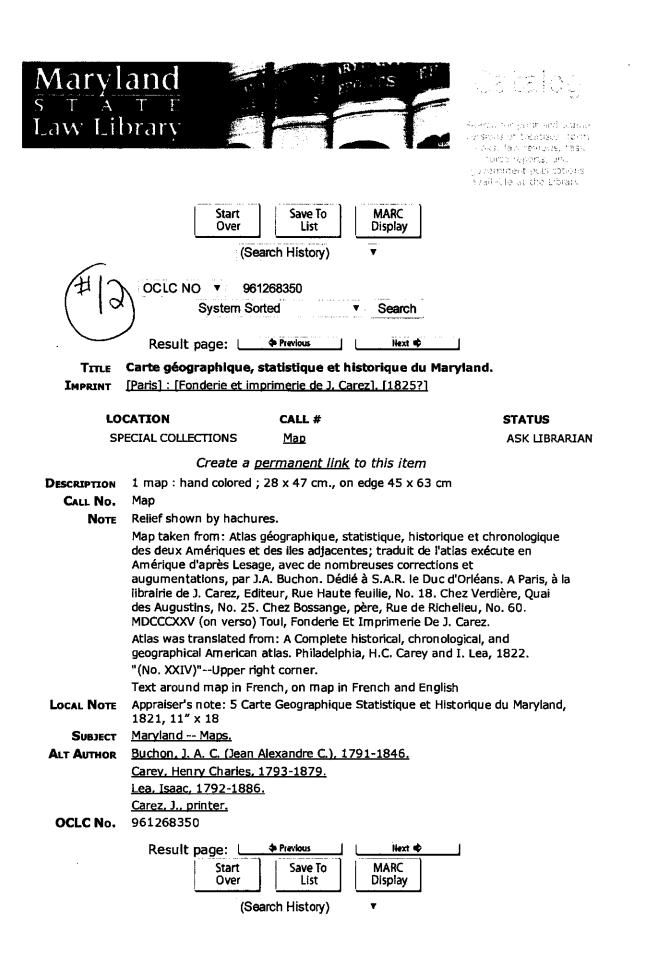
Maryland State Law LibraryRobert C. Murphy Courts of Appeal Building361 Rowe Bivd. Annapolis, MD 21401Phone: 410.260.1430Toll Free in Md 1.888.216.8156Fax 410.260.1572

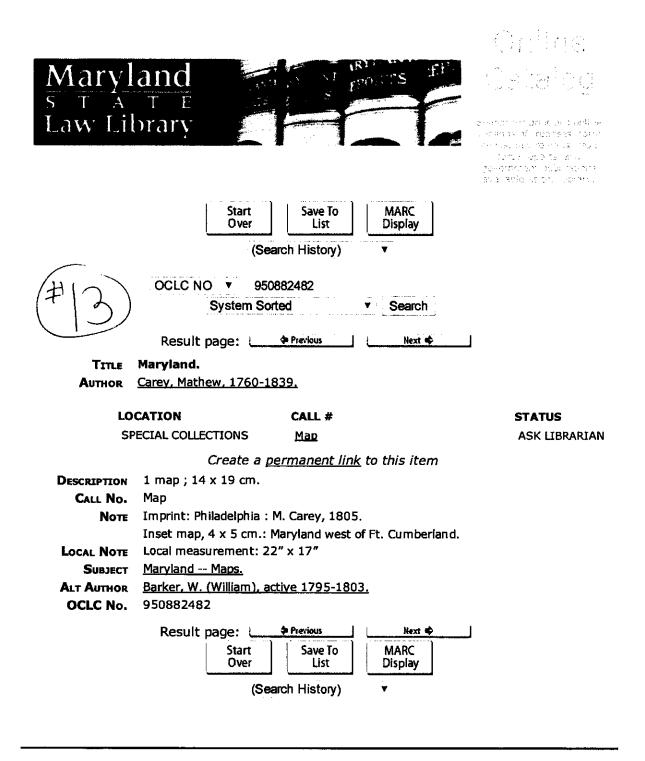


Maryland State Law LibraryRobert C. Murphy Courts of Appeal Building361 Rowe Blvd. Annapolis, MD 21401Phone: 410.260.1430 | Toll Free in Md 1.888.216.8156 | Fax 410.260.1572Open to the publicMon, Wed, Fri 8:00 am to 4:30 pm | Tue and Thu 8:00 am to 9:00 pm | Sat 9:00 am to 4:00pmJawlibrary@mdcourts.gov

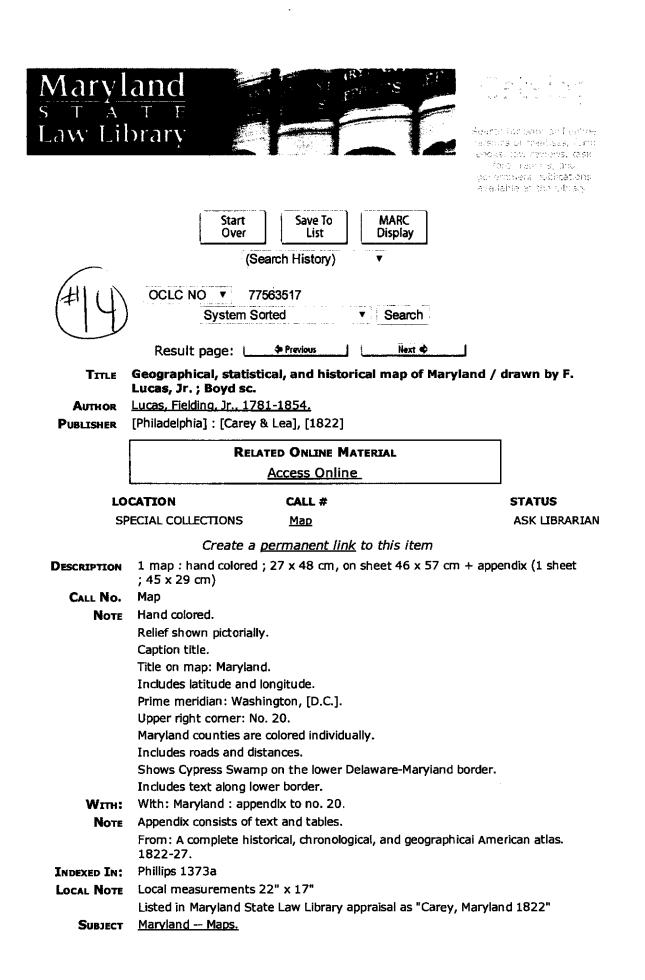


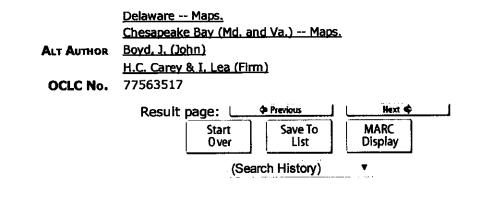






Maryland State Law LibraryRobert C. Murphy Courts of Appeal Building361 Rowe Blvd. Annapolis, MD 21401Phone: 410.260.1430 | Toll Free in Md 1.888.216.8156 | Fax 410.260.1572Open to the publicMon, Wed, Fri 8:00 am to 4:30 pm | Tue and Thu 8:00 am to 9:00 pm | Sat 9:00 am to 4:00pmlawlibrary@mdcourts.gov





#### Maryland State Law Library

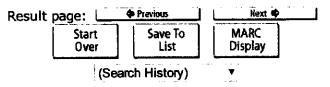
Robert C. Murphy Courts of Appeal Building 361 Rowe Blvd. Annapolis, MD 21401 Phone: 410.260.1430 | Toll Free in Md 1.888.216.8156 | Fax 410.260.1572 Open to the public Mon, Wed, Fri 8:00 am to 4:30 pm | Tue and Thu 8:00 am to 9:00 pm | Sat 9:00 am to 4:00 pm lawlibrary@mdcourts.gov

People's Law Library of Maryland | Maryland Judiciary | Courts of Appeals and Special Appeals | Circuit Courts | District Court

land uter da percupy only brar en das 6 a costs form party the key area tasa Containe and coversion of public cons well ble i Her Eife (g Start MARC Save To Over List Display (Search History) ▼ OCLC NO Y 182553296 System Sorted Search Next 🏟 ł TITLE Maryland, Delaware and the District of Columbia / by Frank A. Gray. AUTHOR Gray, Frank A. PUBLISHER [Philadelphia] : [O.W. Gray], ©1875. LOCATION CALL # STATUS SPECIAL COLLECTIONS Map ASK LIBRARIAN Create a permanent link to this item 2 maps on 1 sheet : hand colored ; 40 x 68 cm and 28 x 32 cm, sheet 46 x DESCRIPTION 73 cm CALL NO. Map Note Hand colored. Relief shown by hachures. Depths shown by isolines. "Copyright 1876 by O.W. Gray & Son." Prime meridians: Greenwich and Washington. [P.] "64" and "65" in top margin. Shows counties, railroads, canals, landmarks, sites and dates of important battles. Verso is blank. Insets: Wilmington, Delaware -- Annapolis Harbor and environs -- Annapolis, the capital of Maryland -- Plan of Dover, the capital of Delaware. Scale 1:31,680. Insets of Wilmington and Annapolis are keyed. CONTENTS Components: [Maryland, Delaware] -- Washington. Appraiser's note: 32 Map of Maryland, Delaware and the District of Columbia LOCAL NOTE with insets of Dover, Wilmington and Annapolis, Philadelphia, 1876, 16.5" x 27" Maryland -- Maps. SUBJECT Delaware -- Maps. Washington (D.C.) -- Maps. Wilmington (Del.) -- Maps. Annapolis (Md.) -- Maps. Dover (Del.) -- Maps. ALT AUTHOR O.W. Gray & Son.

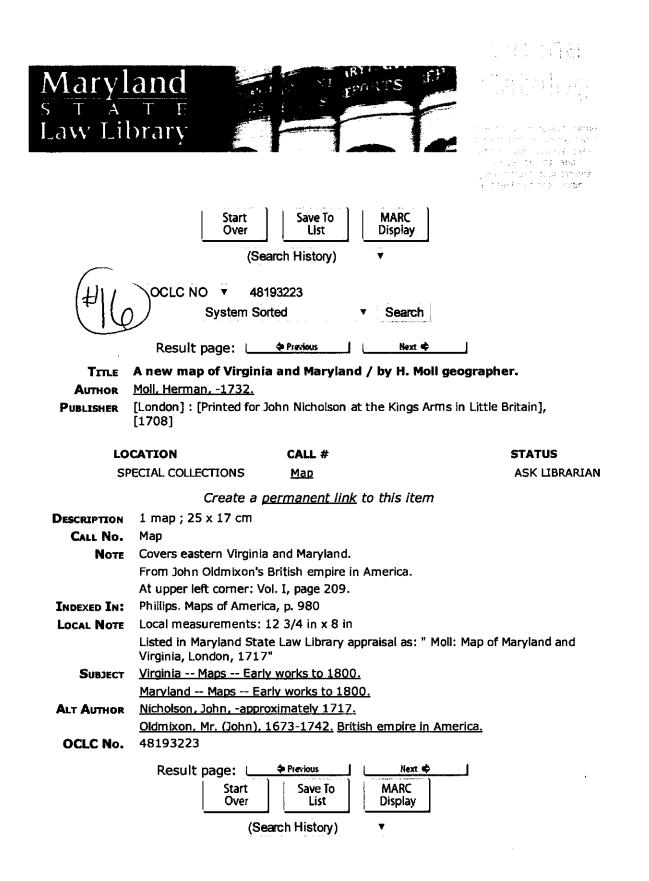
OCLC No. 182553296

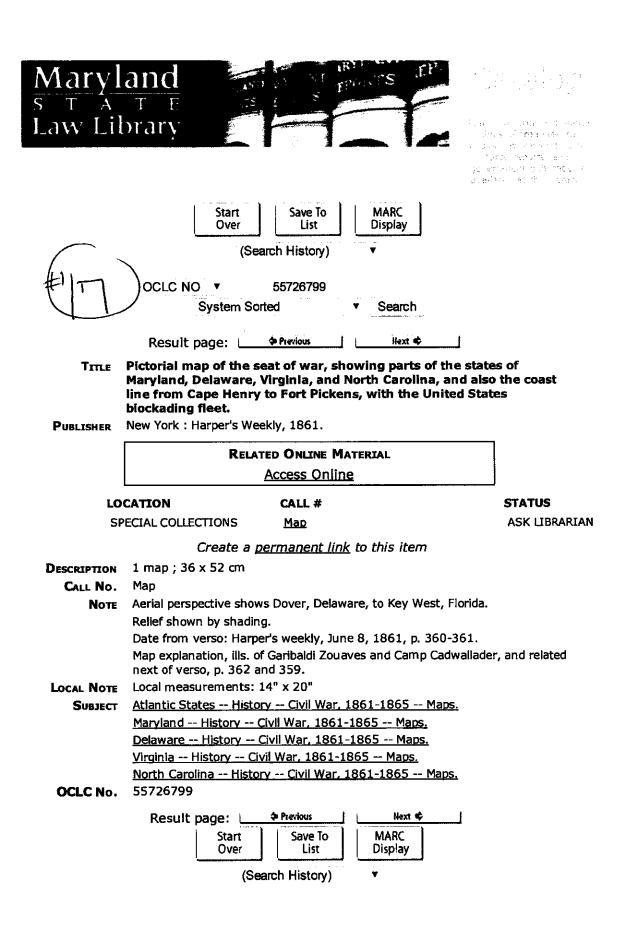
,

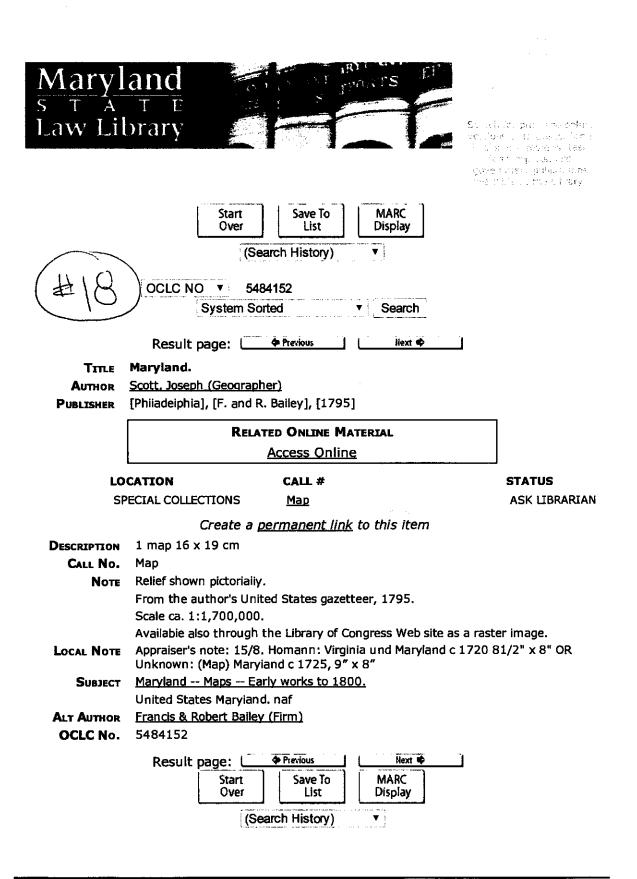


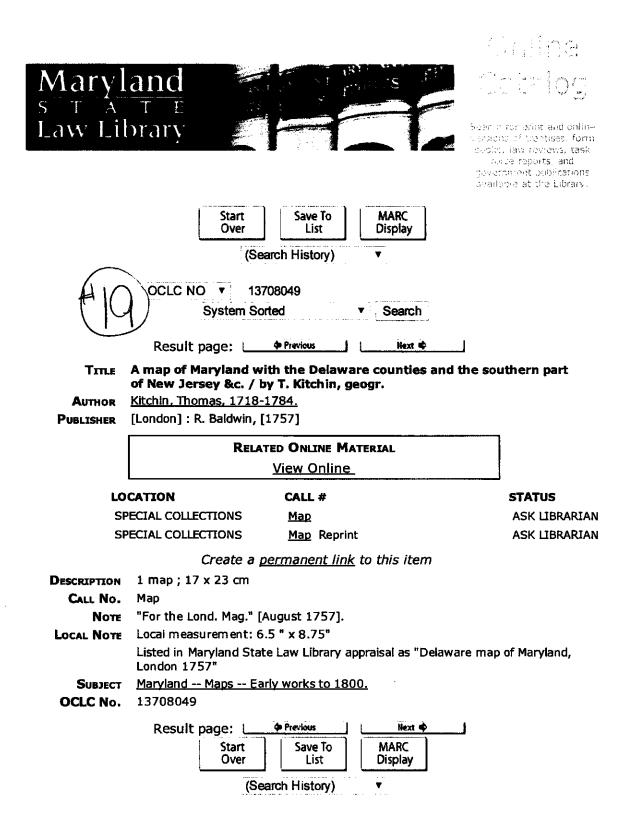
# Maryland State Law LibraryRobert C. Murphy Courts of Appeal Building<br/>361 Rowe Blvd. Annapolis, MD 21401Phone: 410.260.1430 | Toll Free in Md 1.888.216.8156 | Fax 410.260.1572<br/>Open to the publicMon, Wed, Fri 8:00 am to 4:30 pm | Tue and Thu 8:00 am to 9:00 pm | Sat 9:00 am to 4:00<br/>pm<br/>lawlibrary@mdcourts.gov

People's Law Library of Maryland | Maryland Judiciary | Courts of Appeals and Special Appeals | Circuit Courts | District Court

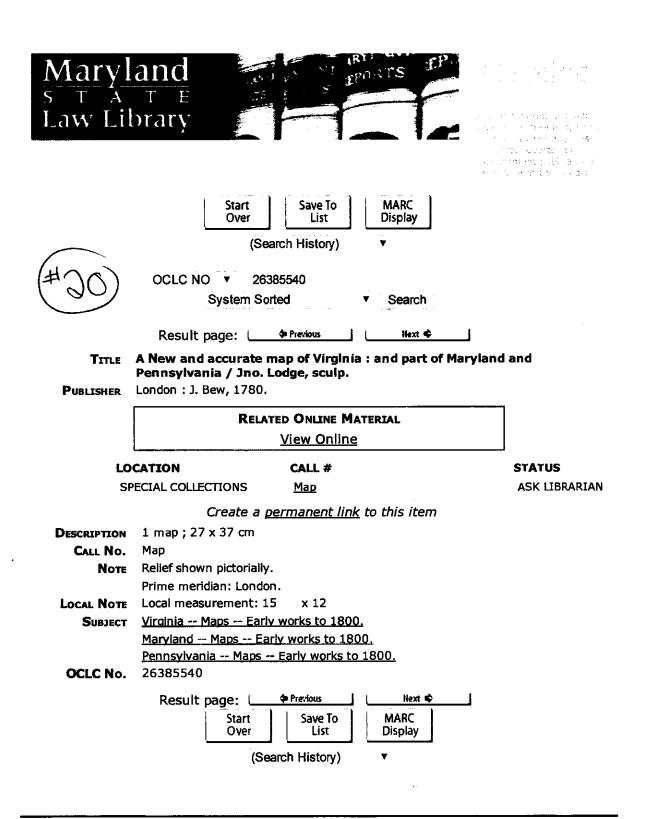




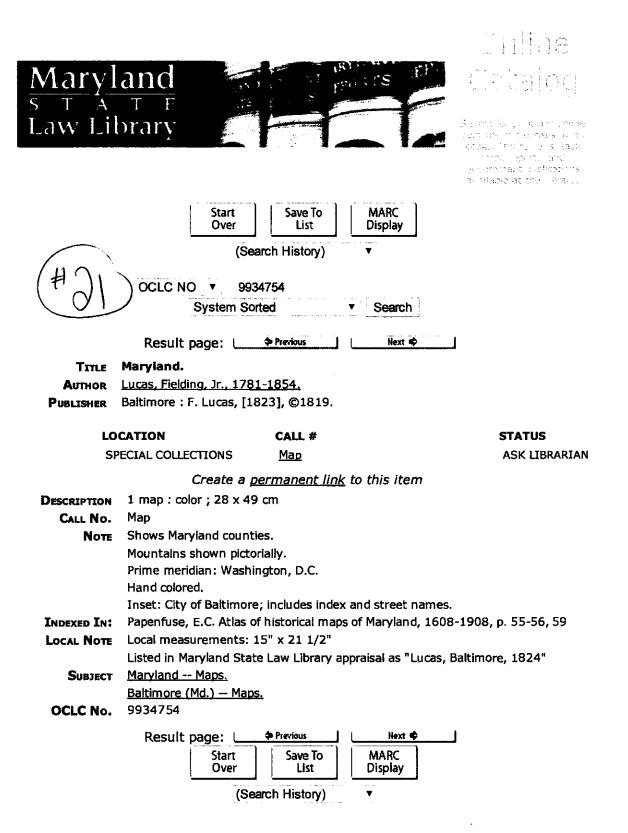


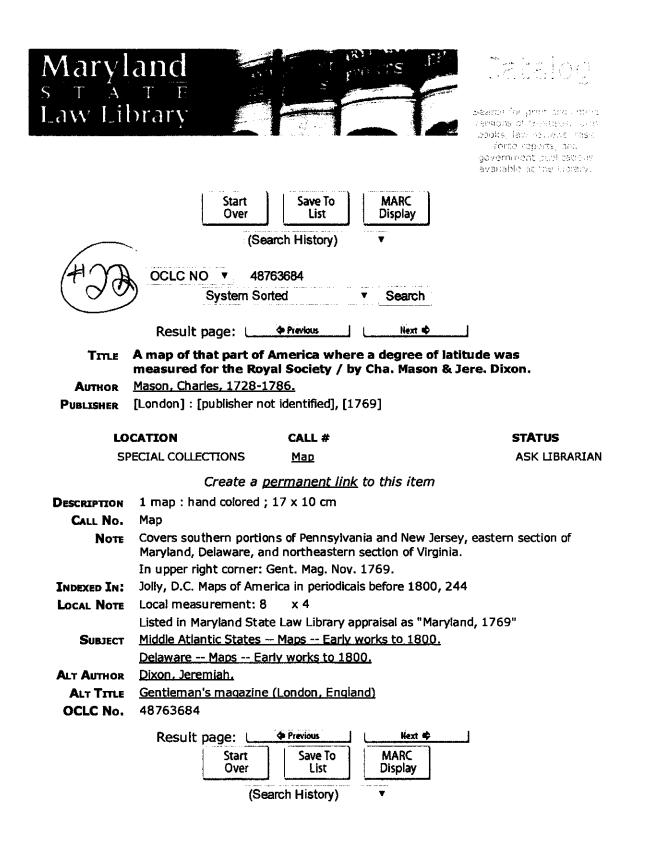


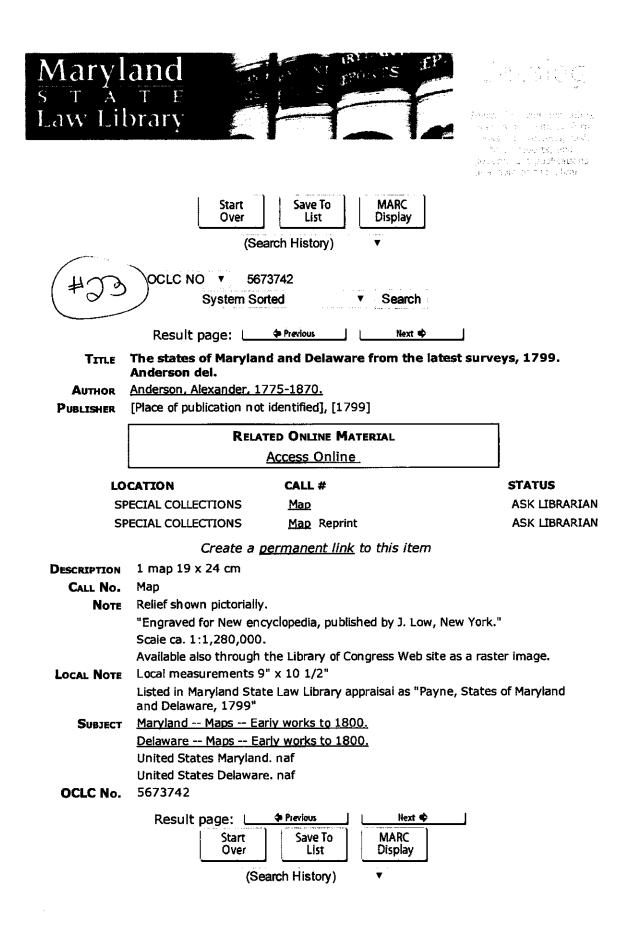
Maryland State Law Library Robert C. Murphy Courts of Appeal Building 361 Rowe Blvd. Annapolis, MD 21401 Phone: 410.260.1430 | Toli Free in Md 1.888.216.8156 | Fax 410.260.1572



Maryland State Law Library Robert C. Murphy Courts of Appeal Building 361 Rowe Blvd. Annapolis, MD 21401 Phone: 410.260.1430 | Toll Free in Md 1.888.216.8156 | Fax 410.260.1572 Open to the public Mon, Wed, Fri 8:00 am to 4:30 pm | Tue and Thu 8:00 am to 9:00 pm | Sat 9:00 am to 4:00



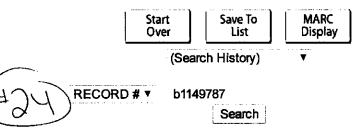








Search for pelop and unline Season on term and Laure Same usi of Charabasi, Semi-noces, Physicales, and inactively, arts, and government publication available at the correspondence

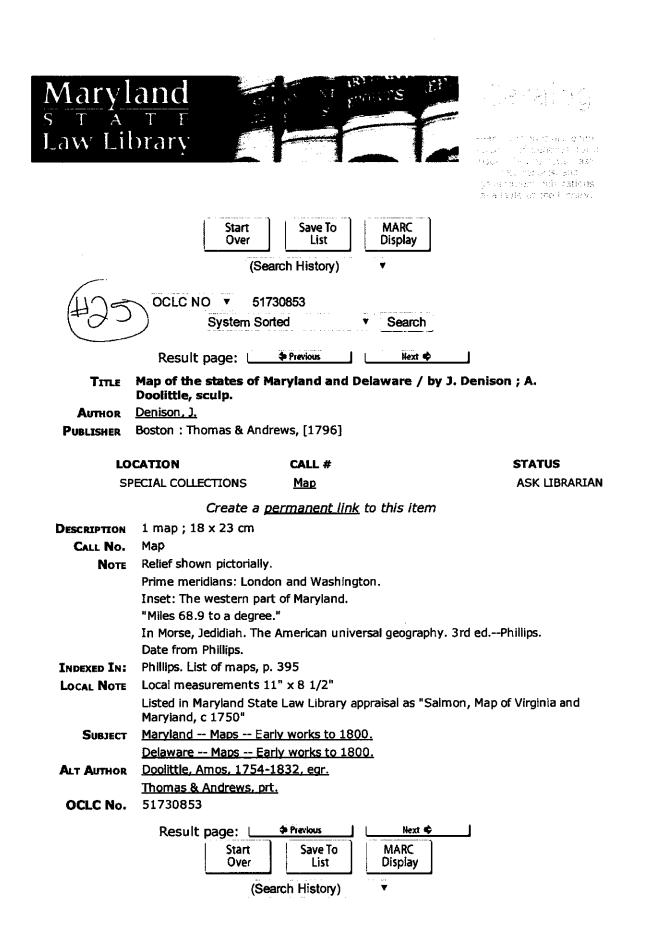


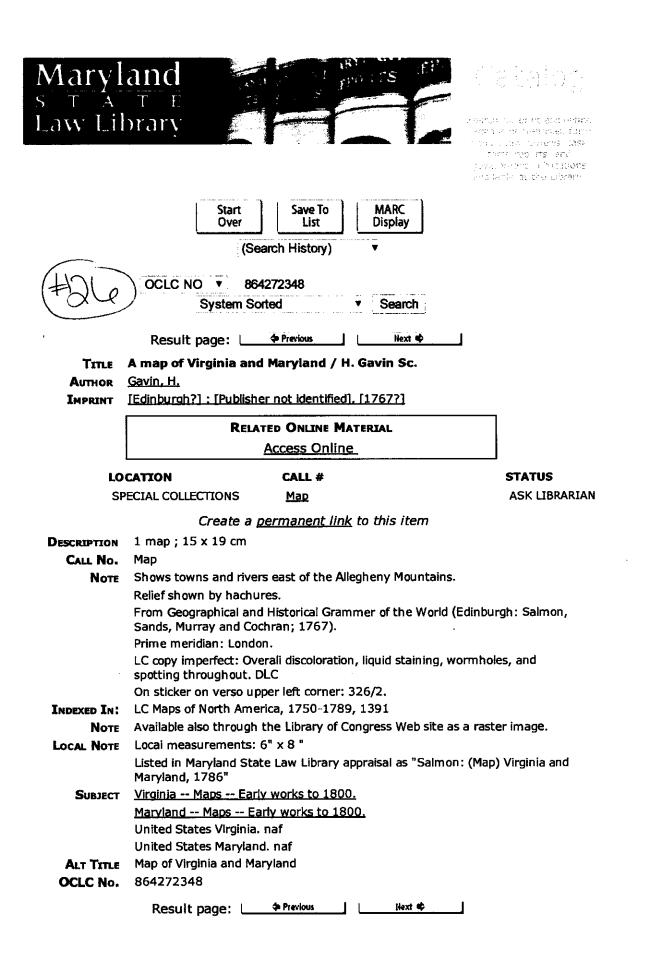
TITLE Carte de la baye de Chesapeack et pays voisins, pour servir à l'Histoire généraie des voyages.

.

Bellin, Jacques Nicolas, 1703-1772. AUTHOR

PUBLISHER	[Paris?] [1757?]					
	RELATED ONLINE MATERIAL					
	View Online					
LO	CALL #	STATUS				
SI	PECIAL COLLECTIONS	Map	ASK LIBRARIAN			
	Create a <u>pe</u>	ermanent link to this item				
DESCRIPTION	DESCRIPTION 1 map 20 x 30 cm					
CALL NO.	Мар					
Note	Note Relief shown pictorially.					
	"Tom. XIV."					
	"No. 8."					
	Scale ca. 1:2,300,000.					
	-	he Library of Congress Web site as a rast	er image.			
LOCAL NOTE Local measurements: 14" x 11 1/2"						
	Listed in Maryland State Chesapeack, 1757"	e Law Library appraisal as "Prevost, Carte	e de la Baye de			
SUBJECT	Chesapeake Bay Region	(Md. and Va.) Maps Early works to :	<u>1800.</u>			
	Middle Atlantic States	Maps Early works to 1800.				
	<u> Virginia Maps Early</u>	works to 1800.				
	Maryland Maps Early works to 1800.					
	United States Middle Atlantic States. Icsh					
	United States Maryland Chesapeake Bay Region. Icsh					
	United States Virginia Chesapeake Bay Region. Icsh					
	United States Maryland. naf					
A	United States Virginia. r					
ALT TITLE						
OCLC No.	5400883					

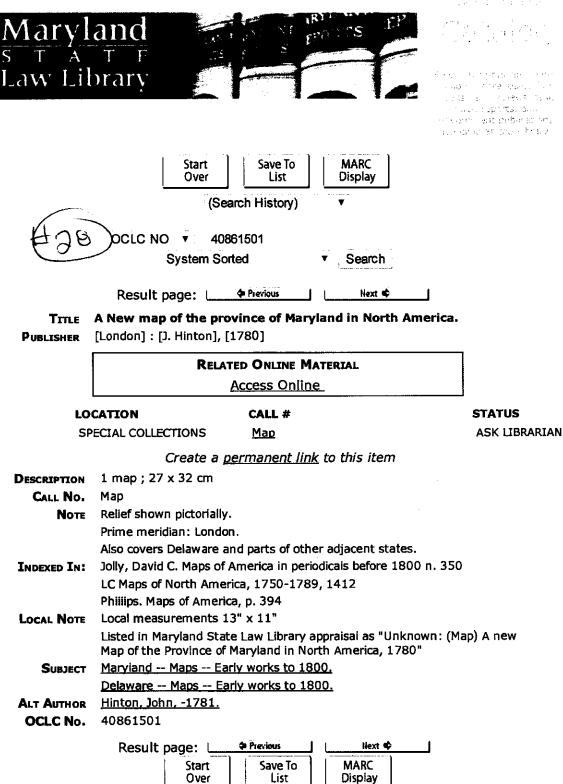




Marvl	and 🦉			Catalog
S T A		-		culuivy
Law Lil				Search for print and online
				versions of treatises, form books, law reviews, task
				force reports, and government publications
			•	available at the Library.
	Start	Save To	MARC	
	Over	List	Display	
	(Sea	rch History)	V	
$(\pm)$	RECORD # V b114	49800		
	9	Search		
Ттпе	C. Virginia und Maryla	and		
	Homann Erben (Firm)	ma.		
PUBLISHER	[Nuremberg] : [Homann	Heirs], [1759?]		
	CATION	CALL #		STATUS
SP	ECIAL COLLECTIONS	Map		ASK LIBRARIAN
	Create a <u>p</u>	ermanent link	to this item	
DESCRIPTION	1 map : hand colored ;	27 x 20 cm		
CALL NO.	Мар			
Note	Hand colored. Relief shown pictorially.			
	1737 ed.: 1 of 4 Moli m		Dominia Angiorum	in America
	Septentrionali; scale ad	ded in bottom rig	ht; from the 1736	5 states of Moli with
	some incorrect names, Maryland State Archive		athins" instead of V	WatkinsCf.
	"C" indicates counties;		sh and Indian plan	tations and houses.
	Possibly from Homann	heirs' Atlas geogr	aphicus maior 1	.759. v. 1, no. 141.
	Shows Chesapeake Bay Region, Maryland, Virginia, portions of Delaware and New Jersey.			
	Title in Latin; map text	in English.		
INDEXED IN:	Swem 203			
LOCAL NOTE	Local measurements: 1			
	Listed in Maryland State Virginia and Maryland, I		praisal as "Senex:	(matted map)
SUBJECT				
	Maryland Maps Early works to 1800.			
	<u> Virginia Maps Early works to 1800.</u> Indians of North America Chesapeake Bay Region (Md. and Va.) Maps			
	Early works to 1800.	ca Chesabeake	Day Region (Mu. a	<u>inu va.) Maps</u>
ALT AUTHOR	Moll, Herman, -1732.			
	Homann Erben (Firm).			entrionali.
• -	Homann Erben (Firm).	Atlas geographic	<u>us maior.</u>	
	•			
OCLC No.	LC No. 183431964			

.

•



(Search History)

Ŧ

Cherry. 11.54 τ. .... en communais pebaras per averanación provintes y